

PAVEMENT MANAGEMENT REPORT



2013

COUNTY OF RIVERSIDE TRANSPORTATION DEPARTMENT

PAVEMENT MANAGEMENT REPORT 2013

Table of Contents

Page

EXECUTIVE SUMMARY	i
Current Total Miles	i
Current Road Network Condition	ii
Current Road Condition By District	ii
Road Network Condition Trendline	iii
Current Road Network Rating By District	iv
Funding History & Miles Treated By Treatment Type	v
Needs Assessment Goal	vi
Funding Shortfall	vii
Project Lists for FY 13	viii
Summary of Changes	viii
Historical PCI	ix
ROAD NETWORK SUMMARY	x
Road Miles	x
California Statewide Needs Assessment	xii
INTRODUCTION	1
Pavement Condition Index	1
Pavement Life Cycle	5
PAVEMENT PRESERVATION	6

PAVEMENT MANAGEMENT REPORT 2013

Table of Contents

	Page
PAVEMENT MANAGEMENT PROGRAM	7
Pavement Management Program-StreetSaver	7
Data Collection Technique and Equipment	9
IMPLEMENTATION OF PAVEMENT PRESERVATION USING BMPs	10
Seal Coat (Preventive) Treatment	10
"GREEN" MATERIALS	12
Reclaimed Asphalt Pavement	12
Full-Depth Reclamation (FDR)	13
Cold In-Place Recycling	14
Rubberized Asphalt Concrete	14
Green Material Usage Summary	15

This report presents an annual summary (fiscal year) of the Riverside County pavement management system and provides pavement condition data of the County's roadway system. It provides an explanation of the importance of having a pavement management system that guides and supports the County in determining pavement needs and priorities within the funding budget. It further describes certain critical key points as far as understanding pavement life cycle and its ranking approach in implementing cost-effective strategies such as the use of pavement preservation through preventive maintenance on roads in good condition.

The County of Riverside Transportation Department continues to use a Pavement Management Program (PMP) that serves as a management tool providing an inventory of all roadways, assessment and rating of pavement condition, records of historical maintenance, budget needs forecasting, and impacts of funding on Countywide pavement condition over a given period of time.

• CURRENT TOTAL MILES

Riverside County maintained 2,164 centerline miles of paved road as of the end of fiscal year 2013. Table 1 shows the breakdown of the road network grouped by functional classification with the average network Pavement Condition Index (PCI).

FUNCTIONAL CLASSIFICATION ¹	CENTERLINE MILES ²	LANE MILES ³	PCI
Arterial	444	948	69
Collector	554	1,107	70
Residential/Local	913	1,815	71
Gravel/Dirt	253	506	-
TOTAL	2,164	4,376	
Overall PCI [FY 2013]	70		

 Table 1. Total Miles (Countywide)

¹⁾ Functional classification is the grouping of roads based on traffic and degree of land access they provide.

²⁾ Centerline mile represents the total length of a road from its starting point to its end point regardless of the pavement width or the number of lanes.

³⁾ Lane mile represents the total length and the lane count of a road from its starting point to its end point. Lane mile takes into account the number of lanes of a road maintained by the County.

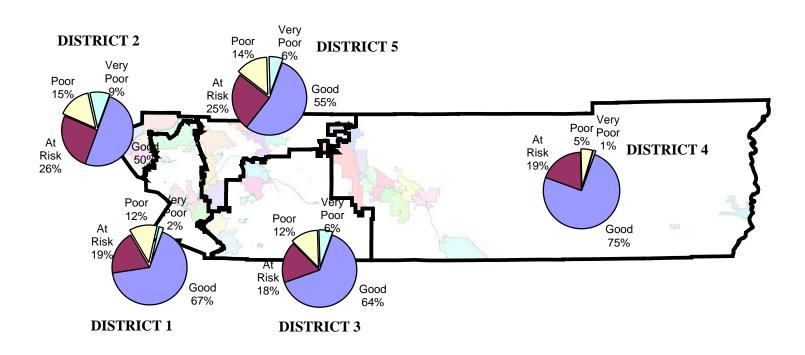
♦ CURRENT ROAD NETWORK CONDITION

Table 2 shows the current pavement condition categorized by condition category and functional classification throughout the county. It also illustrates the total percentage of distressed roads, which covers roads from the AT RISK, POOR, and VERY POOR categories.

CLASSIFICATION	GOOD TO EXCELLENT PCI 70-100	AT RISK PCI 50-69	POOR PCI 25-49	VERY POOR PCI 0-24	TOTAL
ARTERIAL	17%	5%	3%	1%	26%
COLLECTOR	19%	5%	2%	1%	27%
RESIDENTIAL	30%	10%	5%	2%	47%
TOTAL	66%	20%	10%	4%	100%
DISTRESSED	ROADS	34%			

 Table 2. Pavement Condition By Category (FY 2013) - Countywide

◆ CURRENT ROAD CONDITION BY DISTRICT (FY 2013)



♦ ROAD NETWORK CONDITION TRENDLINE

The percentage of mileage categorized by condition rating (good to excellent, at risk, poor, and very poor) over the last 18 years is summarized in Table 3. This table is also presented graphically showing the pavement condition trend in Figure 1 below.

Table 5. Condition Rating (County wide)					
	GOOD TO EXCELLENT PCI 70-100	AT RISK PCI 50-69	POOR PCI 25-49	VERY POOR PCI 0-24	DISTRESSED ROADS ¹
FY 2013	66%	20%	10%	4%	34%
FY 2009	60%	18%	12%	10%	40%
FY 1999	58%	21%	14%	7%	42%
FY 1995	57%	22%	16%	5%	43%

 Table 3. Condition Rating (Countywide)

¹⁾ Distressed roads include roads from the AT RISK, POOR, and VERY POOR categories. Over the last 18 years, the percentage of distressed roads has been gradually declining from 43% to 34%.

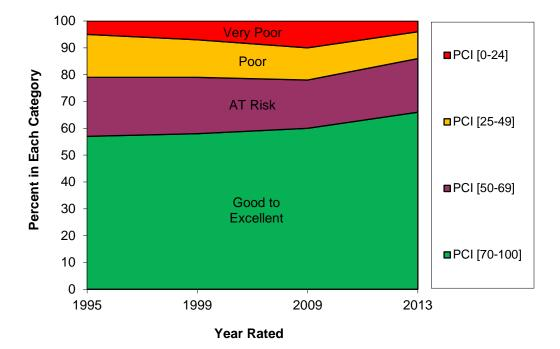


Figure 1. Pavement Condition Trendline (Countywide)

• CURRENT ROAD NETWORK RATING BY DISTRICT (FY 2013)

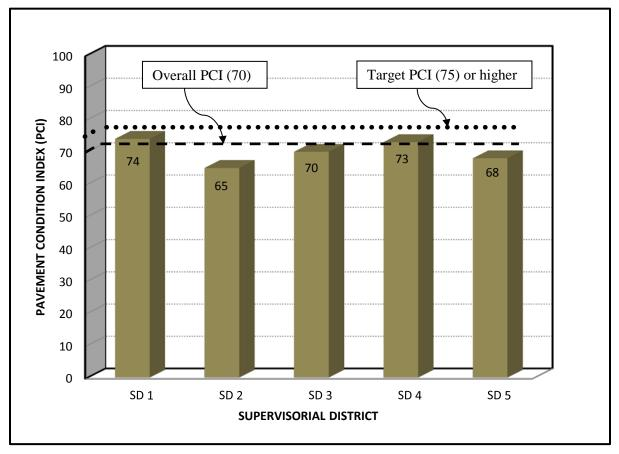


Figure 2. Pavement Condition Index by Supervisorial District

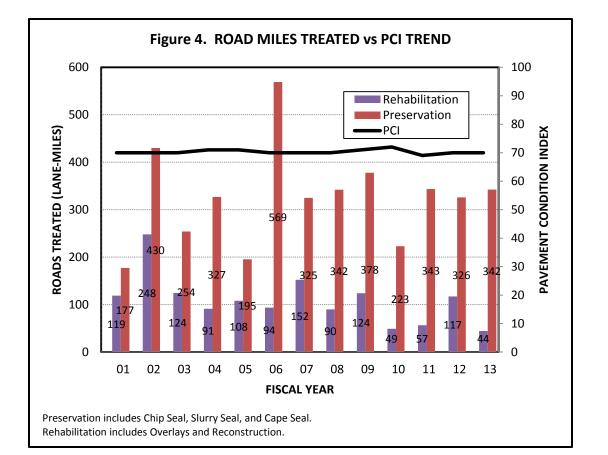
The Target PCI of 75, as shown in Figure 2, is based on a set goal that all pavements throughout the County road network system need to reach a condition where Best Management Practices (BMP) can occur. This means that only the most cost-effective pavement preservation treatments are needed, such as, chip seal, slurry seal, and cape seal. Reaching and maintaining the target PCI offers other benefits (other than cost) such as reduced impact to the public in terms of:

- Construction delays
- Environment (noise, dust, energy usage less greenhouse gas emissions)

As noted on the chart in Figure 2, the overall PCI of 70 is considered "Good" by definition of PCI shown in Figure 7 (page 1), "Relationship between PCI and Condition," of this report. From the generalized pavement deterioration curve shown in Figure 9 (page 5), "Pavement Deterioration Curve," of this report, a PCI below 70 signifies a pavement at risk. The roadway network's life and deterioration accelerates rather rapidly at a PCI between 50 and 69 and if repairs are delayed by just a few years, preventative maintenance could increase the cost of the treatment significantly, as much as ten times.

Figure 3. FUNDING vs PCI TREND 50 100 Preservation 90 45 Rehabilitation 3.0 40 80 PAVEMENT CONDITION INDEX PCI 70 35 DOLLARS (MILLIONS) 30 60 25 50 40.8 40 20 6.6 1.8 15 30 23.7 23.3 23. 20 10 19.7 9.2 18. 4.8 4 9 5 10 0 0 02 03 08 01 04 05 06 07 09 10 12 13 11 **FISCAL YEAR** Preservation includes Chip Seal, Slurry Seal, and Cape Seal. Rehabilitation includes Overlays and Reconstruction. Spending spikes in 2008, 2009 & 2011 were caused by Prop 1B, Transportation Bonds for Local Roads.





♦ NEEDS ASSESSMENT GOAL

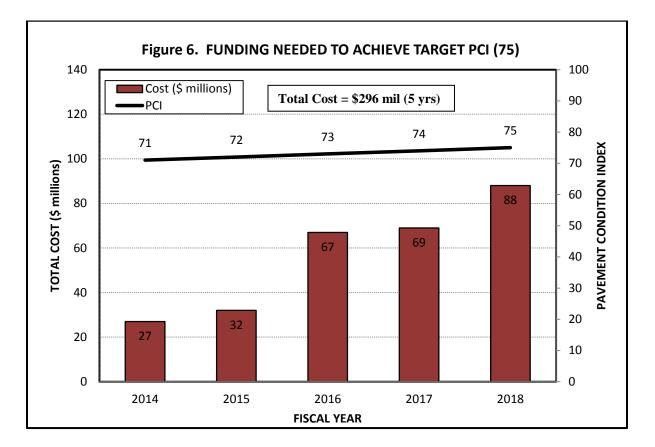
In determining the pavement needs to maintain the network condition at an acceptable level, a needs assessment goal must first be defined. The goal is as follows:

• attain a PCI of 75 or higher where Best Management Practices (BMPs) can be implemented. These BMPs encompass the use of the most cost-effective pavement preservation treatments.

For this goal to be effective, it should be attainable within a specific timeframe. Two funding scenarios were analyzed to determine the impact of various funding levels in terms of the overall change in PCI. These scenarios are:

- Figure 5. PCI AT CURRENT FUNDING (CONSTANT FOR 5 YRS) Available Funds (\$ millions) Available Cash = \$100 mil (5 yrs) PCI (\$ 30 25 20 20 15 10 10 PAVEMENT CONDITION INDEX **FISCAL YEAR**
- 1. Impact of current funding on PCI
- 2. Funding required to achieve BMP in 5 years

As illustrated by the funding scenario in Figure 5, maintaining the current funding of \$20 million annually for the next 5 years will have an impact on the PCI of the road network. Initially for the first year, the PCI will be 70 starting in 2014 then gradually declining to 64 over a 5-year period.



♦ FUNDING SHORTFALL

Given the two funding scenarios illustrated in Figure 5 and Figure 6 for the needs and available cash, the funding shortfall can be calculated. For each scenario, the total cost or available cash is simply the sum of each cost or available cash per year for 5 years. As depicted in Table 4, the shortfall is \$183 million. Clearly, the available funding is inadequate in meeting the BMP goal within the period analyzed. Based on the results of this analysis, approximately \$183 million of additional funding is needed to bring the pavement condition of the county roads to an overall PCI of 75.

Tuble if Tuhung Shorthan (bused on Turger 1 of of 70)			
	5-Year	Available	Funding
Goal	Needs	Funds	Shortfall
	(\$ millions)	(\$ millions)	(\$ millions)
Achieve BMP (PCI=75) in 5 years	\$ 283	\$ 100	\$ (183)

Table 4.	Funding	Shortfall ((based on	Target PCI o	of 75)
	I ununis	Shortan	(Dabea on	I ul got I OI U	, 1 1 0 j

• PROJECT LIST FOR FY 13

List of projects for rehabilitation and pavement preservation including slurry seal and chip seal are available in the County's website at:

http://rctlma.org/Portals/7/documents/pamphlets/fy13_tip.pdf

• SUMMARY OF CHANGES

Table 5 through Table 7 lists the changes to the 2013 Pavement Management Report (PMR) from the previous 2011 and 2012 PMRs. These changes include maintained road miles, network conditions, PCI, and funding shortfall.

Table 5. Koad Nilles			
PMR Year	Total Miles	PCI	
2011	2,147	69	
2012	2,179	70	
2013	2,164	70	

Table 5. Road Miles

Table 6. Road Condition

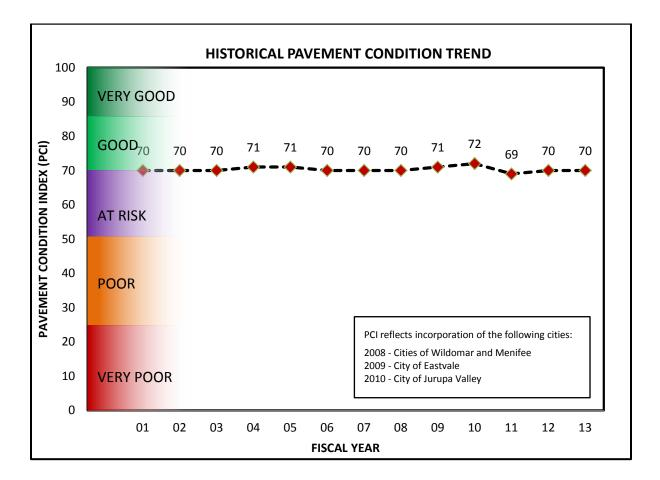
Road Condition			
Koau Condition	2011	2012	2013
Good to Excellent [PCI 70-100]	64%	68%	66%
At Risk [PCI 50-69]	17%	17%	20%
Poor [PCI 25-49]	9%	7%	10%
Very Poor [PCI 0-24]	10%	8%	4%

Table 7. Funding Shortfall

PMR Year	Funding Req'd [PCI=75] (\$ millions)	Funding Shortfall (\$ millions)
2011	\$ 248	\$ (148)
2012	\$ 296	\$ (196)
2013	\$ 283	\$ (183) [†]

[†] denotes a decrease in funding shortfall from the previous year because of Prop 1B.

As shown in Table 7, the funding shortfall calculated for 2013 was reduced by \$13 million from the 2012 funding calculation. The reduction is due, in part, to the Proposition 1B (Prop 1B) funds received in 2008, 2009, and 2011. These additional funds are also depicted in Figure 3 as spikes on the bar graph. Road projects utilizing the Prop 1B funds were mostly roads in the "Very Poor" category. Selecting road projects in this category resulted in lowering the percentage of the "Very Poor" roads from 10 percent in 2011 to 4 percent in 2013, as noted in Table 6.



♦ HISTORICAL PCI

ROAD NETWORK SUMMARY

► Road Miles

Riverside County maintains approximately 2,164 centerline miles of paved road as of the end of fiscal year 2013. The total miles may not reflect all new tract/subdivision roads being approved and entered into the county maintained public road system. There is approximately a 3 to 6 month lag time from the time a new road is fully constructed to the time it enters into the county maintained roadway system. Table 1 shows the breakdown of the countywide road network grouped by functional classification with the average network Pavement Condition Index (PCI). Table 8 through Table 13 depicts total miles and PCI by supervisorial district.

FUNCTIONAL CLASSIFICATION	CENTERLINE MILES	LANE MILES
Arterial	444	948
Collector	554	1,107
Residential/Local	913	1,815
Gravel/Dirt	253	506
TOTAL	2,164	4,376
Overall PCI [FY 2013]	70	

Table 8. Total Miles (Countywide)

 Table 9. Total Miles (District 1)

FUNCTIONAL CLASSIFICATION	CENTERLINE MILES	LANE MILES
Arterial	115	263
Collector	71	143
Residential/Local	231	462
Gravel/Dirt	14	28
TOTAL	431	896
Average PCI	74	

FUNCTIONAL CLASSIFICATION	CENTERLINE MILES	LANE MILES					
Arterial	10	28					
Collector	16	36					
Residential/Local	41	82					
Gravel/Dirt	7	14					
TOTAL	74	160					
Average PCI	65	5					

 Table 10. Total Miles (District 2)

 Table 11. Total Miles (District 3)

FUNCTIONAL CLASSIFICATION	CENTERLINE MILES	LANE MILES
Arterial	124	270
Collector	121	242
Residential/Local	278	551
Gravel/Dirt	59	118
TOTAL	582	1,181
Average PCI	70)

 Table 12. Total Miles (District 4)

FUNCTIONAL CLASSIFICATION	CENTERLINE MILES	LANE MILES					
Arterial	128	255					
Collector	283	565					
Residential/Local	240	477					
Gravel/Dirt	147	294					
TOTAL	798	1,591					
Average PCI	7:	3					

	mes (District 5)					
FUNCTIONAL CLASSIFICATION	CENTERLINE MILES	LANE MILES				
Arterial	68	133				
Collector	62	120				
Residential/Local	123	243				
Gravel/Dirt	26	52				
TOTAL	279	548				
Average PCI	68					

 Table 13. Total Miles (District 5)

► California Statewide Needs Assessment

Since 2008, the California Statewide Needs Assessment Project has been valuable to a majority of counties and cities statewide in providing the condition of the total transportation network specifically local streets and roads. Based on the Assessment Project findings, Riverside County roads are better than the statewide average. The average PCI in the State of California of all counties remain at 66 in 2014 (similar from the 2012 assessment report). The PCI ranges from a high of 77 in Orange County to a low of 33 in Amador County. For a detailed report of the condition of California roads and rehabilitation needs, refer to the annual "California Local Streets and Roads Needs Assessment 2014 Update" at www.savecaliforniastreets.org.

INTRODUCTION

A Pavement Management Program (PMP) is a decision-making tool that assists the County in making cost-effective decisions related to the maintenance and rehabilitation of roadway pavements. It provides a process or system for rating pavement condition, establishing a consistent maintenance and repair schedule, and evaluating the effectiveness of maintenance treatment strategies. The PMP used by the County of Riverside Transportation Department is called "StreetSaver." This program was developed by the Metropolitan Transportation Commission (MTC), which is the transportation planning, coordinating, and financing agency for the nine-county San Francisco Bay Area - Alameda, Contra Costa, Marin, Napa, San Francisco, San Mateo, Santa Clara, Solano and Sonoma. Other users of the PMP from outside the bay region are cities, counties, universities, and consulting firms in Southern California.

Pavement Condition Index

In the MTC StreetSaver software, the pavement condition assessment is based on collecting data to determine the type, amount, and severity of surface distress for each segment of pavement being managed. The distress data is used to calculate a Pavement Condition Index (PCI), which is based on a visual survey of the pavement and a numerical index between 0 and 100, with 0 being defined as failed roadway and 100 representing an excellent pavement (newly paved). Figure 7 shows the relationship between the PCI and pavement condition. Photos showing examples of pavement in excellent through very poor condition are shown in Figure 8A through 8F.

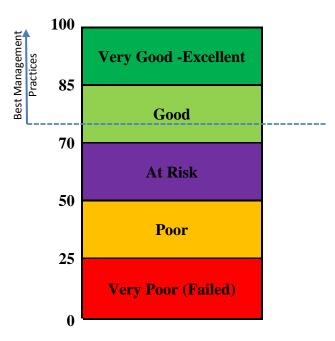


Figure 7. Relationship Between PCI and Condition



Figure 8A. PCI=98 (Excellent Condition)



Figure 8B. PCI=85 (Very Good Condition)



Figure 8C. PCI=78 (Good Condition)



Figure 8D. PCI=56 (At Risk Condition)



Figure 8E. PCI=30 (Poor Condition)



Figure 8F. PCI<10 (Very Poor Condition)

► Pavement Life Cycle

A critical concept in overall pavement life is the timing of maintenance and rehabilitation (resurfacing or reconstruction) actions being undertaken before the pavement falls beyond the optimum rehabilitation point. Figure 9 demonstrates this concept. Notice that for the first 75 percent of pavement life, the pavement condition drops by about 40 percent. However, if left untreated, it only takes another 12 percent of pavement life for the pavement condition to drop another 40 percent. Additionally, in order to restore pavement condition to a predetermined or an acceptable minimum level (i.e., PCI of 70 or higher), it will cost 4 to 5 times as much if the pavement is allowed to deteriorate for 2 to 3 years beyond the optimum rehabilitation point (PCI of 50), as illustrated in Figure 9.

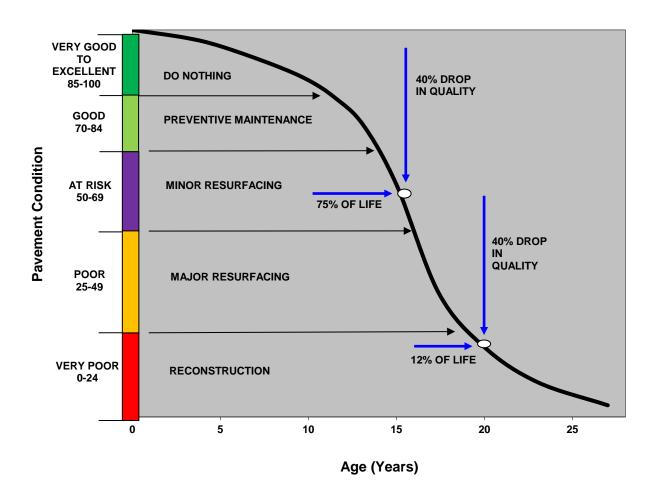


Figure 9. Pavement Deterioration Curve

As defined by the Federal Highway Administration (FHWA) Pavement Preservation Expert Task Group¹, "Pavement Preservation is a program employing a network level, long-term strategy that enhances pavement performance by using an integrated, cost-effective set of practices that extend pavement life, improve safety, and meet motorist expectations." Pavement preservation represents a proactive approach in maintaining existing roadways to reduce costly, time-consuming rehabilitation and reconstruction and the associated traffic disruptions to the traveling public.

An effective pavement preservation program will treat pavements while they are still in good condition and prior to the need for major reconstruction work. By applying a cost-effective treatment at the right time, the pavement is restored almost to its original condition. Figure 10 illustrates the concept of pavement preservation as it relates to enhancing pavement performance, extending pavement life, and ensuring taxpayer dollars are utilized wisely while providing improved safety and mobility to the public.

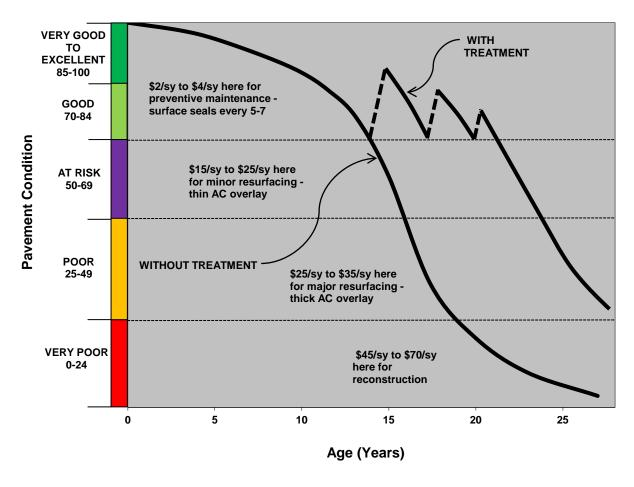


Figure 10. Pavement Deterioration Curve With and Without Treatment

¹ Pavement Preservation definition can be found at <u>http://www.fhwa.dot.gov/pavement/preservation/091205.cfm</u>

As depicted in Figure 4, the cumulative effect of systematic, successive preservation treatments is the postponement of costly resurfacing and reconstruction. During the life of a pavement, the cumulative discount value of the series of pavement preservation treatments is substantially less than the discounted value of the more extensive, higher cost of reconstruction and generally more economical than the cost of major resurfacing.

PAVEMENT MANAGEMENT PROGRAM

Pavement Management Program – StreetSaver

A Pavement Management Program (PMP) is a tool that assists the County in making costeffective decisions related to the maintenance and rehabilitation of roadway pavements. It provides a decision-making process or system for rating pavement condition, establishing a consistent maintenance and repair schedule, and evaluating the effectiveness of maintenance treatment strategies. A PMP is also an optimizing tool that facilitates the prioritization of current and future needs to make the best use of available funds. The goal of a pavement management program is to strategize cost effective treatments to pavement sections that will deliver the best performance for the funds allocated. Simply put, a pavement management system saves public funds. An example of a PMP is shown in Figure 11.

In the absence of a PMP, jurisdictions that lack the tools to strategize how to spend limited funds are likely to choose the "Worst First" approach to repair their roads. This approach

makes use of limited funds for costly reconstruction where few roads can be repaired. Long-term use of this strategy will return the least performance for the public funds and result in decline of the overall quality of the jurisdictions' pavement network.

| Ion ID | T E10275A HAVENSIDE 10522A RIDEAU ST 2157 2157 20TH ST | 0 ETHI
CT 3151
6121
25TH
WN DR 198
MA/9 | ANAC RD
E TISDALE ST
E RIDEAU ST
4ST
S YOUNGSTOWN.
CH AFB | Begin Point 4
= 0.000
0.000
0.000
0.000

 | 00
 | | 2 R-
2 R-
2 R-

 | Residentia
Residentia
Residentia
Residentia | Mocal
Mocal
Mocal
Mocal | 6
= | Length #
2587.00
1057.00
612.00
1154.00 | Width 4
31.0
32.0
31.0
26.0
 | | | Slab Lengt -
0.0
0.0
0.0
0.0 | =
00
00
00 | Widte 2
0.00
0.00
0.00
0.00
 | | CuDeS
=
0
0
1 |
|---|---|--|---
--
--
--|--|---
--
--
--|--|---|--|--|---
--|--|--|---|---
--|--|
| E VAN
VAN BUREN AVE
VAN BUREN AVE
VAN DELLER OF IN
VAN DELLER OF IN
VAN BUREN BEV
VAN BUREN BEV
VAN DER DE T
VAN UNDEN CT
VAN DELLE OF V | BL - 58M5614 SHERMAN R T - E10275A Havenside 00520A Hidbeut ST 2157 20TH ST M5132 YOUNGSTO 0.46615 A215 046519 20T'N SEA V | 0 ETHI
CT 3151
6121
25TH
WN DR 198
MA/9 | ANAC RD
E TISDALE ST
E RIDEAU ST
4ST
S YOUNGSTOWN.
CH AFB | =
0.000
0.000

 | 00
 | 0.0000 | 2 R-
2 R-
2 R-
2 R-
2 R-

 | Residentia
Residentia
Residentia
Residentia | Mocal
Mocal
Mocal
Mocal | | 2587.00
1057.00
612.00 | 31.0
32.0
31.0
 | | 90197.00
33824.00
18972.00 | - 0.0
0.0
0.0 | =
00
00
00 | - 0.06
0.00
0.00
 | 8 | -
0
0
1 |
| VAN BUREN AVE
VANDELIK OF N
VANDELIK OF N
VAN BELIK OF N
VAN BELIK OF VAN
VAN BERVER
VAN BERVER
VAN UNDEN OF
VAN UNDELIK OF | - 689/5414 SHERMAN R
T - 6102/56A HAVENSIDE
(0522A HIDEAU ST
2057 201H ST
M5322 YOUNGSTON
0 - M5415 1-215
0 - M5419 200 N SEA V | D ETHU
CT 2051
0521
25TH
wN DR 198
MARI | ANAC RD
E TISDALE ST
E RIDEAU ST
4 ST
S YDUNGSTOWN.
CH AFB | 0.000

 | 00
 | 0.0000 | 2 R-
2 R-
2 R-
2 R-
2 R-

 | Residentia
Residentia
Residentia | Mocal
Mocal
Mocal | - | 2587.00
1057.00
612.00 | 31.0
32.0
31.0
 | | 90197.00
33824.00
18972.00 | 0.0 | 00 | 0.00
 | 8 | 0
0
1 |
| VANDEWATER S
VANDALE CT - M
VAN DELL RD - M
VANDERRIT CT
VAN BLREN BLV
VANDER VER R
VAN UNDEN CT
VANDEN LE CT | T E10275A HAVENSIDE 10522A RIDEAU ST 2157 2157 20TH ST | CT 2151
6121
25TH
wN DR 198
MA/9 | E TISDALE ST
E RIDEAU ST
4 ST
S YOUNGSTOWN.
CHAFB | 0.000

 | 00
 | 0.0000 | 2 R-
2 R-
2 R-

 | Residentia
Residentia
Residentia | Mocal
Mocal
Mocal | | 1057.00
612.00 | 32.0
31.0
 | | 33824.00
18972.00 | 0.0 | 00 | 0.00
 | 0 | 0 |
| VANDALE CT - M
VAN DELL RD - M
VANDERRILT CT
VAN BUREN BLV
VANDER VERR BLV
VAN UNDEN CT
VAN UNDEN CT | 10522A RIDEAU ST
2157 20TH ST
M5132 YOUNGSTOV
0 -M5415 1215
0 -M6119 200"N SEA V | 6121
25TH
WN DR 198
MARI | E RIDEAU ST
4 ST
5 YDUNGSTOWN.,
ICH AFB | 0.000

 | 00
 | | 2 R -
2 R -

 | Residentia
Residentia | MLocal
MLocal | | 612.00 | 31.0
 | 1 | 18972.00 | 0.0 | 00 | 0.00
 | 0 | 1 |
| VAN DELL RD - N
VANDERBILT CT
VAN BUREN BLV
VANDER VEER F
VAN UNDEN CT
VANDHELLE CT | 2157 20TH ST
- M5132 YOUNGSTON
D - M5415 1-215
D - M5119 200"N SEA V | 25TH
WN DR 198
MA/9 | 4 ST
S YOUNGSTOWN
CH AFB | 0.000

 | 00
 | | 2 R-

 | Residentia | Mocal. | | |
 | | | | |
 | | |
| VANDERBILT CT
VAN BUREN BLV
VANDER VEER F
VAN UNDEN CT
VANDHELLE CT | - M5132 YOUNGSTON
D - M5415 1-215
D - M5119 200 N SEA V | WN DR 198
MARI | S YOUNGSTOWN.
CH AFB | 0.000

 | 00
 | |

 | | | | 1154.00 | 26.0
 |) (| | | |
 | | |
| VAN BUREN BLV
VANDER VEER F
VAN UNDEN CT
VANDHELLE CT | 0 - M5415 I-215
0 - M6119 200'N SEA V | MAPI | CH AFB |

 |
 | |

 | | | | |
 | | | | |
 | | |
| VANDER VEER F
VAN LINDEN CT
VANCHELLE CT | 0 - M6119 200'N SEA V | | |

 |
 | |

 | Residentia | Mocal | | 198.00 | 33.0
 | | 6534.00 | 0.0 | | 0.00
 | 0 | |
| VAN UNDEN CT
VANDHELLE CT | | 1EW RD SH 1 | |

 | 00
 | 0.0000 | 2 A - 1

 | literal | | | 605.00 | 21.0
 |) | 12705.00 | 0.0 | .0 | 0.00
 | 0 | 0 |
| VANCHELLE CT | | | | 0.0

 | Deterior
 | ation Carv |

 | | | | |
 | | | | |
 | - | 0 |
| | | | E STANFORD ST | 0.0

 | File Winds
 | |

 | | | | |
 | | | | |
 | | 1 |
| | | | E STANFORD ST |

 | HIE WITCH
 | pawa. |

 | | | | |
 | | | | |
 | 00 | 1 |
| | | | TERN CREST DR | 0.0

 |
 | | Deter

 | ioratic | n Cu | vo for | Pavem | ent Se
 | ction (| \$1454 | A - 02 | 1 |
 | 2 | 0 |
| VANDERHILL CIP | | | E WESTERN CRES. | 0.0

 | -
 | |

 | non time | in our | | i arcin | cin oc
 | outon (| 01101 | | 1 |
 | | 1 |
| VAN GOYEN LN | | | N GABRIEL METS. |

 | COO HE
 | 61-02.2 |

 | | | | |
 | | | | |
 | 1 | 0 |
| | | | |

 | 80
 | | -

 | | | | |
 | | | | |
 | 1 | 0 |
| | | | |

 |
 | |

 | | - | - | |
 | | | | |
 | - P | 0 |
| | | | |

 | 60
 | |

 | - | | | - |
 | | 1 | | | -
 | . P | 0 |
| | | | |

 |
 | |

 | | | | |
 | - | | | |
 | 2 | 1 |
| | | | |

 | 40
 | - |

 | - | | _ | - | -
 | | | - | | -
 | - 1 | 8 |
| | | | |

 |
 | |

 | | | | |
 | | | | |
 | | 0 |
| | | | |

 | 20
 | |

 | | | | - | -
 | | | | - |
 | i N | 0 |
| | | | | 0.0

 | 100
 | |

 | | | | |
 | | | | |
 | | ă. |
| VAN BUREN BLV | | | |

 |
 | | 2010/02/02

 | | | 140 | |
 | | | | |
 | · • | 0 |
| | | | |

 | 10
 | 0 0 | 3 8

 | 10 | 2 2 | 22 | 8 8 | ŝ
 | 8 8 | 8 | 8 | 04 04 | 2
 | - P | 0 |
| | | | |

 |
 | N 4 |

 | | 0 N | • | 0 0 | 8
 | N . 4 | | | D N | S. C
 | | 0 |
| VAN BUREN BLV | | | |

 |
 | |

 | | | | | 3
 | Fam | by Curve | 1 | Artistar | Circle
 | | 0 |
| VAN BUREN BUV | | | | 0.0

 |
 | |

 | | | | |
 | | | 107 | Maintena | ance
 | | 9 |
| VAN BUREN BLV | | IVE SH B | O OFF RAMP |

 |
 | |

 | | | | |
 | | | V | Treatme | nts
 | - D | 0 |
| | | | |

 |
 | |

 | | | | |
 | Cum | ent PCI | | |
 | | 0 |
| | | | |

 |
 | |

 | | | | |
 | | | | |
 | | 0. |
| | | | |

 | 4.3
 | 514544 | 02 🛌

 | | | | |
 | | | | |
 | Close) | 0 |
| | | | |

 | -
 | |

 | | | | (|
 | 1 | Sec. 1 | | | 0.21
 | | 0 |
| 12240 BLIDENLEY | CAREAN BOTHET | 100 | 007.0110 |

 |
 | | 2.04

 | - P | | *** | esce co. |
 | | 17410.00 | | 50 | 0.00
 | | • |
| | | | |

 |
 | * K M | R Hatoy

 | | | | |
 | | | | |
 | | |
| ent Transact Date PCI | Transact Type Treatment | Surface | Comments |

 |
 | Mairi | tenance Date

 | Treat | meri | | | Thickness
 | Avea | Cost | New PC | J OHP | CI Commen
 | 14 | |
| 06/06/1987 0 | Creation | Asphalt Concrete | Split From S145. |

 |
 | 7/8/2 | 1010

 | THE | K AD OVE | RLAVI251 | INCHES) |
 | | D \$0 | 10 | 0 | 28 OVERLA
 | Y 815 HM | AARBER |
| 08/27/1999 93 | /exal inspection | Asphalt Concrete | Split From S145. |

 |
 | |

 | | | | |
 | | | | |
 | | |
| 10/01/2004 35 | /sual inspection | Asphalt Concrete | Spilt From S145_ |

 |
 | |

 | | | | |
 | | | | |
 | | |
| 10/20/2008 34 | /isual inspection | Asphalt Concrete | Split From S145. |

 |
 | |

 | | | | |
 | | | | |
 | | |
| 07/08/2010 100 | M&R THICK AC OVE | Asphalt Concrete | |

 |
 | |

 | | | | |
 | | | | |
 | | |
| | | | |

 |
 | |

 | | | | |
 | | | | |
 | | |
| 18/27/2010 100 | 3pik | Asphalt Concrete | Split From S145_ |

 |
 | |

 | | | | | | | | | | | | | | | | | | | | |
 | | | | |
 | | |
| | Veik GINYELIN - V Veik GINYELIN - V | Weik DDPEN, M. Heeft TUT IN THE WEIK TUT IN THE WEIK WEIK WEIK WEIK WEIK WEIK WEIK WEI | Weik SDPTEN, M. Heeft
Weik SDPTEN, M. S. Status
Weik SDPTEN, M. | View GOPKILL HORSE THE GARREL MERICE THE THE GARREL MERICE View GOPKILL HORSE BEELERSE VIEW BEELERSE VIEW View GOPKILL HORSE BEELERSE VIEW SPELERSE VIEW View GOPKILL HORSE SPELERSE VIEW SPELERSE VIEW VIEW GOPKILL HORSE <td>Weik SDPEN, M. HWOIT THE N. BARRIEL WITH, THUSTER M. Weik SDPEN, M. HWOIT THE N. BARRIEL WITH, THUSTER M. Weik SDPEN, M. HWOIT, HUBBER, M. M. STERDER V. Subschler Weik SDPEN, Stock Steake, Sterner W. Kurcht Sterner Sterner Sterner Weik SDPEN, Stock Steake, Sterner W. Kurcht Sterner Sterner Sterner Weik SDPEN, Stock Steake, Sterner Sterner Sterner Sterner Weik SDPEN, Stock Steake, Sterner Sterner Sterner Weik SDPEN, Stock Steake, Sterner</td> <td>View 607K1L // AR689 View 607K1L // AR689 View 607KL // AR684 View 607KL // AR684 View 607KL // AR684 View 607KL // AR684 View 607KL // AR684 View 607KL // AR684 View 607KL // AR684 View 607KL // AR684 View 607KL // AR684 View 607KL // AR684 View 607KL // AR684 View 607KL // AR684 View 607KL // AR684 View 607KL // AR684 View 607KL // AR684 View 607KL // AR684 View 607KL // AR684 View 607KL // AR684 View 607KL // AR684 View 607KL // AR684 View 607KL // AR684 View 607KL // AR684 View 607KL // AR684 View 607KL // AR684 View 607KL // AR684 View 607KL // AR684 View 607KL // AR684 View 607KL // AR684 View 607KL // AR684 View 607KL // AR684 View 607KL // AR684 View 607KL // AR684 View 607KL // AR684 View 607KL // AR684 View 607KL // AR684 View 607KL // AR684 View 607KL // AR684 View 607KL // AR684 View 607KL // AR684 View 607KL // AR684 View 607KL // AR684 View 607KL // AR684 View 607KL // AR684 View 607KL // AR684 View 607KL // AR684 View 607KL // AR684 View 607KL // AR6</td> <td>View GOYELLI - JORDE THY 16 JURIEL STUDY JURIEL STUDY JURIEL STUDY View GOYELLI - HORDE VIEW GOYELLI - HORDE VIEW GOYELLI - HORDE JURIEL STUDY JURIEL STUDY<td>View Construct. Hereits View Construct</td><td>VIX ROYELLA HADE
VIX ROYELLA</td><td>VIX RUTCHLA HARES
VIX RUTCHLA H</td><td>VIX RUTCELL HARDS VIX HERE VIX RUTCELL VIX VIX VIX VIX VIX VIX VIX VIX VIX VIX</td><td>Viel (CPC) Lives (1) Viel (Viel (CPC)) Viel (Viel (CPC)) Viel (CPC) Lives (1) Viel (Viel (CPC)) Viel (Viel (CPC)) Viel (CPC) Lives (1) Viel (Viel (CPC)) Viel (Viel (CPC)) Viel (CPC) Lives (1) Viel (Viel (CPC)) Viel (Viel (CPC)) Viel (CPC) Lives (1) Viel (Viel (CPC)) Viel (Viel (CPC)) Viel (CPC) Lives (1) Viel (Viel (CPC)) Viel (Viel (CPC)) Viel (CPC) Lives (1) Viel (Viel (CPC)) Viel (Viel (CPC)) Viel (CPC) Lives (1) Viel (Viel (CPC)) Viel (Viel (CPC)) Viel (CPC) Lives (1) Viel (Viel (CPC)) Viel (Viel (CPC)) Viel (CPC) Lives (1) Viel (Viel (CPC)) Viel (Viel (CPC)) Viel (CPC) Lives (1) Viel (Viel (CPC)) Viel (Viel (CPC)) Viel (CPC) Lives (1) Viel (Viel (CPC)) Viel (Viel (CPC)) Viel (CPC) Lives (1) Viel (Viel (CPC)) Viel (Viel (CPC)) Viel (CPC) Lives (1) Viel (Viel (CPC)) Viel (Viel (CPC)) Viel (CPC) Lives (1) Viel (Viel (CPC)) Viel (Viel (CPC)) Viel (CPC) Lives (1) Viel (Viel (CPC)) Viel (Viel (CPC))</td><td>We sprok hu Hells
We sprok hu Hells
Hells
Hells
Hells
Hells
Hells
Hells
Hells
Hells
Hells
Hells
Hells
Hells
Hells
Hells
Hells
Hells
Hells
Hells
Hells
Hells
Hells
Hells
Hells
Hells
Hells
Hells
Hells
Hells
Hells
Hells
Hells
Hells
Hells
Hells
Hells
Hells
Hells
Hells
Hells
Hells
Hells
Hells
Hells
Hells
Hells
Hells
Hells
Hells
Hells
Hells
Hells
Hells
Hells
Hells
Hells
Hells
Hells
Hells
Hells
Hells
Hells
Hells
Hells
Hells
Hells
Hells
Hells
Hells
Hells
Hells
Hells
Hells
Hells
Hells
Hells
Hells
Hells
Hells
Hells
Hells
Hells
Hells
Hells
Hells
Hells
Hells
Hells
Hells
Hells
Hells
Hells
Hells
Hells
Hells
Hells
Hells
Hells
Hells
Hells
Hells
Hells
Hells
Hells
Hells
Hells
Hells
Hells
Hells
Hells
Hells
Hells
Hells
Hells
Hells
Hells
Hells
Hells
Hells
Hells
Hells
Hells
Hells
Hells
Hells
Hells
Hells
Hells
Hells
Hells
Hells
Hells
Hells
Hells
Hells
Hells
Hells
Hells
Hells
Hells
Hells
Hells
Hells
Hells
Hells
Hells
Hells</td><td>View Construction View Construction View Construction View Construction View Construction View Construction View Construction View Const</td><td>We sprok hu Hells
We sprok hu Hells
Hells
Hells
Hells
Hells
Hells
Hells
Hells
Hells
Hells
Hells
Hells
Hells
Hells
Hells
Hells
Hells
Hells
Hells
Hells
Hells
Hells
Hells
Hells
Hells
Hells
Hells
Hells
Hells
Hells
Hells
Hells
Hells
Hells
Hells
Hells
Hells
Hells
Hells
Hells
Hells
Hells
Hells
Hells
Hells
Hells
Hells
Hells
Hells
Hells
Hells
Hells
Hells
Hells
Hells
Hells
Hells
Hells
Hells
Hells
Hells
Hells
Hells
Hells
Hells
Hells
Hells
Hells
Hells
Hells
Hells
Hells
Hells
Hells
Hells
Hells
Hells
Hells
Hells
Hells
Hells
Hells
Hells
Hells
Hells
Hells
Hells
Hells
Hells
Hells
Hells
Hells
Hells
Hells
Hells
Hells
Hells
Hells
Hells
Hells
Hells
Hells
Hells
Hells
Hells
Hells
Hells
Hells
Hells</td><td>We spreak Live we spreak Live we spreak the spreak spreak</td><td>View Schroll, Lives View Schrol, Lives View Schrol, Lives</td><td>Versions Livers Unit Aussission Status (Livers Unit Aussission</td><td>Weitsche Linder Um in deelles Mitht Statut and and and and and and and and and and</td></td> | Weik SDPEN, M. HWOIT THE N. BARRIEL WITH, THUSTER M. Weik SDPEN, M. HWOIT THE N. BARRIEL WITH, THUSTER M. Weik SDPEN, M. HWOIT, HUBBER, M. M. STERDER V. Subschler Weik SDPEN, Stock Steake, Sterner W. Kurcht Sterner Sterner Sterner Weik SDPEN, Stock Steake, Sterner W. Kurcht Sterner Sterner Sterner Weik SDPEN, Stock Steake, Sterner Sterner Sterner Sterner Weik SDPEN, Stock Steake, Sterner Sterner Sterner Weik SDPEN, Stock Steake, Sterner | View 607K1L // AR689 View 607K1L // AR689 View 607KL // AR684 View 607KL // AR684 View 607KL // AR684 View 607KL // AR684 View 607KL // AR684 View 607KL // AR684 View 607KL // AR684 View 607KL // AR684 View 607KL // AR684 View 607KL // AR684 View 607KL // AR684 View 607KL // AR684 View 607KL // AR684 View 607KL // AR684 View 607KL // AR684 View 607KL // AR684 View 607KL // AR684 View 607KL // AR684 View 607KL // AR684 View 607KL // AR684 View 607KL // AR684 View 607KL // AR684 View 607KL // AR684 View 607KL // AR684 View 607KL // AR684 View 607KL // AR684 View 607KL // AR684 View 607KL // AR684 View 607KL // AR684 View 607KL // AR684 View 607KL // AR684 View 607KL // AR684 View 607KL // AR684 View 607KL // AR684 View 607KL // AR684 View 607KL // AR684 View 607KL // AR684 View 607KL // AR684 View 607KL // AR684 View 607KL // AR684 View 607KL // AR684 View 607KL // AR684 View 607KL // AR684 View 607KL // AR684 View 607KL // AR684 View 607KL // AR684 View 607KL // AR6 | View GOYELLI - JORDE THY 16 JURIEL STUDY JURIEL STUDY JURIEL STUDY View GOYELLI - HORDE VIEW GOYELLI - HORDE VIEW GOYELLI - HORDE JURIEL STUDY JURIEL STUDY <td>View Construct. Hereits View Construct</td> <td>VIX ROYELLA HADE
VIX ROYELLA</td> <td>VIX RUTCHLA HARES
VIX RUTCHLA H</td> <td>VIX RUTCELL HARDS VIX HERE VIX RUTCELL VIX VIX VIX VIX VIX VIX VIX VIX VIX VIX</td> <td>Viel (CPC) Lives (1) Viel (Viel (CPC)) Viel (Viel (CPC)) Viel (CPC) Lives (1) Viel (Viel (CPC)) Viel (Viel (CPC)) Viel (CPC) Lives (1) Viel (Viel (CPC)) Viel (Viel (CPC)) Viel (CPC) Lives (1) Viel (Viel (CPC)) Viel (Viel (CPC)) Viel (CPC) Lives (1) Viel (Viel (CPC)) Viel (Viel (CPC)) Viel (CPC) Lives (1) Viel (Viel (CPC)) Viel (Viel (CPC)) Viel (CPC) Lives (1) Viel (Viel (CPC)) Viel (Viel (CPC)) Viel (CPC) Lives (1) Viel (Viel (CPC)) Viel (Viel (CPC)) Viel (CPC) Lives (1) Viel (Viel (CPC)) Viel (Viel (CPC)) Viel (CPC) Lives (1) Viel (Viel (CPC)) Viel (Viel (CPC)) Viel (CPC) Lives (1) Viel (Viel (CPC)) Viel (Viel (CPC)) Viel (CPC) Lives (1) Viel (Viel (CPC)) Viel (Viel (CPC)) Viel (CPC) Lives (1) Viel (Viel (CPC)) Viel (Viel (CPC)) Viel (CPC) Lives (1) Viel (Viel (CPC)) Viel (Viel (CPC)) Viel (CPC) Lives (1) Viel (Viel (CPC)) Viel (Viel (CPC)) Viel (CPC) Lives (1) Viel (Viel (CPC)) Viel (Viel (CPC))</td> <td>We sprok hu Hells
We sprok hu Hells
Hells
Hells
Hells
Hells
Hells
Hells
Hells
Hells
Hells
Hells
Hells
Hells
Hells
Hells
Hells
Hells
Hells
Hells
Hells
Hells
Hells
Hells
Hells
Hells
Hells
Hells
Hells
Hells
Hells
Hells
Hells
Hells
Hells
Hells
Hells
Hells
Hells
Hells
Hells
Hells
Hells
Hells
Hells
Hells
Hells
Hells
Hells
Hells
Hells
Hells
Hells
Hells
Hells
Hells
Hells
Hells
Hells
Hells
Hells
Hells
Hells
Hells
Hells
Hells
Hells
Hells
Hells
Hells
Hells
Hells
Hells
Hells
Hells
Hells
Hells
Hells
Hells
Hells
Hells
Hells
Hells
Hells
Hells
Hells
Hells
Hells
Hells
Hells
Hells
Hells
Hells
Hells
Hells
Hells
Hells
Hells
Hells
Hells
Hells
Hells
Hells
Hells
Hells
Hells
Hells
Hells
Hells
Hells
Hells
Hells
Hells
Hells
Hells
Hells
Hells
Hells
Hells
Hells
Hells
Hells
Hells
Hells
Hells
Hells
Hells
Hells
Hells
Hells
Hells
Hells
Hells
Hells
Hells
Hells
Hells
Hells
Hells
Hells
Hells
Hells
Hells
Hells
Hells
Hells
Hells
Hells</td> <td>View Construction View Construction View Construction View Construction View Construction View Construction View Construction View Const</td> <td>We sprok hu Hells
We sprok hu Hells
Hells
Hells
Hells
Hells
Hells
Hells
Hells
Hells
Hells
Hells
Hells
Hells
Hells
Hells
Hells
Hells
Hells
Hells
Hells
Hells
Hells
Hells
Hells
Hells
Hells
Hells
Hells
Hells
Hells
Hells
Hells
Hells
Hells
Hells
Hells
Hells
Hells
Hells
Hells
Hells
Hells
Hells
Hells
Hells
Hells
Hells
Hells
Hells
Hells
Hells
Hells
Hells
Hells
Hells
Hells
Hells
Hells
Hells
Hells
Hells
Hells
Hells
Hells
Hells
Hells
Hells
Hells
Hells
Hells
Hells
Hells
Hells
Hells
Hells
Hells
Hells
Hells
Hells
Hells
Hells
Hells
Hells
Hells
Hells
Hells
Hells
Hells
Hells
Hells
Hells
Hells
Hells
Hells
Hells
Hells
Hells
Hells
Hells
Hells
Hells
Hells
Hells
Hells
Hells
Hells
Hells
Hells
Hells</td> <td>We spreak Live we spreak Live we spreak the spreak spreak</td> <td>View Schroll, Lives View Schrol, Lives View Schrol, Lives</td> <td>Versions Livers Unit Aussission Status (Livers Unit Aussission</td> <td>Weitsche Linder Um in deelles Mitht Statut and and and and and and and and and and</td> | View Construct. Hereits View Construct | VIX ROYELLA HADE
VIX ROYELLA | VIX RUTCHLA HARES
VIX RUTCHLA H | VIX RUTCELL HARDS VIX HERE VIX RUTCELL VIX | Viel (CPC) Lives (1) Viel (Viel (CPC)) Viel (Viel (CPC)) Viel (CPC) Lives (1) Viel (Viel (CPC)) Viel (Viel (CPC)) Viel (CPC) Lives (1) Viel (Viel (CPC)) Viel (Viel (CPC)) Viel (CPC) Lives (1) Viel (Viel (CPC)) Viel (Viel (CPC)) Viel (CPC) Lives (1) Viel (Viel (CPC)) Viel (Viel (CPC)) Viel (CPC) Lives (1) Viel (Viel (CPC)) Viel (Viel (CPC)) Viel (CPC) Lives (1) Viel (Viel (CPC)) Viel (Viel (CPC)) Viel (CPC) Lives (1) Viel (Viel (CPC)) Viel (Viel (CPC)) Viel (CPC) Lives (1) Viel (Viel (CPC)) Viel (Viel (CPC)) Viel (CPC) Lives (1) Viel (Viel (CPC)) Viel (Viel (CPC)) Viel (CPC) Lives (1) Viel (Viel (CPC)) Viel (Viel (CPC)) Viel (CPC) Lives (1) Viel (Viel (CPC)) Viel (Viel (CPC)) Viel (CPC) Lives (1) Viel (Viel (CPC)) Viel (Viel (CPC)) Viel (CPC) Lives (1) Viel (Viel (CPC)) Viel (Viel (CPC)) Viel (CPC) Lives (1) Viel (Viel (CPC)) Viel (Viel (CPC)) Viel (CPC) Lives (1) Viel (Viel (CPC)) Viel (Viel (CPC)) | We sprok hu Hells
We sprok hu Hells
Hells
Hells
Hells
Hells
Hells
Hells
Hells
Hells
Hells
Hells
Hells
Hells
Hells
Hells
Hells
Hells
Hells
Hells
Hells
Hells
Hells
Hells
Hells
Hells
Hells
Hells
Hells
Hells
Hells
Hells
Hells
Hells
Hells
Hells
Hells
Hells
Hells
Hells
Hells
Hells
Hells
Hells
Hells
Hells
Hells
Hells
Hells
Hells
Hells
Hells
Hells
Hells
Hells
Hells
Hells
Hells
Hells
Hells
Hells
Hells
Hells
Hells
Hells
Hells
Hells
Hells
Hells
Hells
Hells
Hells
Hells
Hells
Hells
Hells
Hells
Hells
Hells
Hells
Hells
Hells
Hells
Hells
Hells
Hells
Hells
Hells
Hells
Hells
Hells
Hells
Hells
Hells
Hells
Hells
Hells
Hells
Hells
Hells
Hells
Hells
Hells
Hells
Hells
Hells
Hells
Hells
Hells
Hells
Hells
Hells
Hells
Hells
Hells
Hells
Hells
Hells
Hells
Hells
Hells
Hells
Hells
Hells
Hells
Hells
Hells
Hells
Hells
Hells
Hells
Hells
Hells
Hells
Hells
Hells
Hells
Hells
Hells
Hells
Hells
Hells
Hells
Hells
Hells
Hells
Hells
Hells | View Construction View Construction View Construction View Construction View Construction View Construction View Construction View Const | We sprok hu Hells
We sprok hu Hells
Hells
Hells
Hells
Hells
Hells
Hells
Hells
Hells
Hells
Hells
Hells
Hells
Hells
Hells
Hells
Hells
Hells
Hells
Hells
Hells
Hells
Hells
Hells
Hells
Hells
Hells
Hells
Hells
Hells
Hells
Hells
Hells
Hells
Hells
Hells
Hells
Hells
Hells
Hells
Hells
Hells
Hells
Hells
Hells
Hells
Hells
Hells
Hells
Hells
Hells
Hells
Hells
Hells
Hells
Hells
Hells
Hells
Hells
Hells
Hells
Hells
Hells
Hells
Hells
Hells
Hells
Hells
Hells
Hells
Hells
Hells
Hells
Hells
Hells
Hells
Hells
Hells
Hells
Hells
Hells
Hells
Hells
Hells
Hells
Hells
Hells
Hells
Hells
Hells
Hells
Hells
Hells
Hells
Hells
Hells
Hells
Hells
Hells
Hells
Hells
Hells
Hells
Hells
Hells
Hells
Hells
Hells
Hells | We spreak Live we spreak Live we spreak the spreak | View Schroll, Lives View Schrol, Lives View Schrol, Lives | Versions Livers Unit Aussission Status (Livers Unit Aussission | Weitsche Linder Um in deelles Mitht Statut and |

Figure 11. Pavement Management Program - StreetSaver

In 1998, the County began monitoring its roadway system using a PMP developed by the Metropolitan Transportation Commission (MTC), which is the transportation planning, coordinating, and financing agency for the nine-county San Francisco Bay. It is widely used by cities and counties throughout the State of California and used by some jurisdictions nationwide and other countries. In 2003, the MTC software was renamed to StreetSaver.

Inspection of pavement conditions is performed every year on one-fourth of the County's pavement network, which places all roads on a four-year inspection cycle. A field inspection or visual inspection survey is conducted by pavement raters (two-man crew) who walk each individual road segment evaluating the pavement for signs of distresses. In early 2012, the County switched its data collection approach from paper inspection sheets to a hand-held computer device, as depicted in Figure 12. Not only does a handheld device accelerate the collection of pavement distress data, but it also reduces paper usage - an environmentally friendly methodology.



Figure 12. Tablet device use in road inspection.

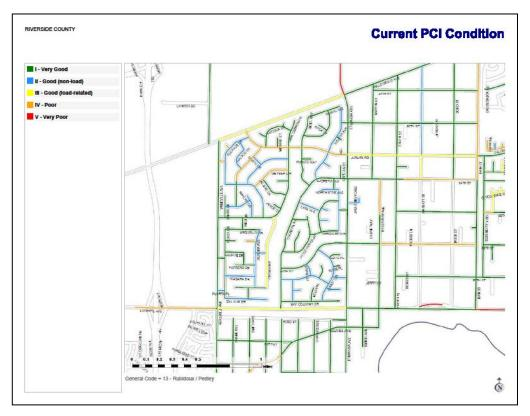


Figure 13. PMP result on GIS map.

The integration of the PMP with Geographic Information Systems (GIS) has provided the County a snapshot of the roadway network to better organize the data collected and facilitates in the decision-making in selecting roads to be included for treatment/repair in the upcoming fiscal year. An example of the PMP/GIS integration is shown in Figure 13.

► Data Collection Technique and Equipment

The County invests millions of dollars each year in pavement maintenance activities. Records of performance of the pavement maintenance treatments placed during these activities are crucial in order to determine which treatment alternative is the best option to use. With advancements in data collection practices and equipment, the County invested in a Ground Penetrating Radar (GPR) and a Falling Weight Deflectometer (FWD) in addition to its already established data collection methodology of using coring and visual inspection survey. Figure 14 and Figure 15 depict the road data collection equipment.



Figure 14. County's Coring Rig

The GPR is used to measure pavement layer thickness and detect groundwater or voids beneath the pavement. The FWD characterizes pavement structural condition. Data collected from this state of the art equipment provide new information that can be used to improve pavement management recommendations as well as support the County's pavement rehabilitation and design activities.



Figure 15. FWD and GPR Data Collection Equipment

IMPLEMENTATION OF PAVEMENT PRESERVATION USING BEST MANAGEMENT PRACTICES

In Riverside County, implementation of pavement preservation is just as important as other services provided to the public in terms of restoring and improving roadways for public safety. The maintenance activities performed through public contracts and in-house County forces include routine maintenance, responding to public safety concerns (repairing of potholes, patching localized deteriorated pavements, etc.), and pavement preservation treatments.

Preserving roads already in good condition rather than allowing them to deteriorate is the County's objective in spending the taxpayer's money cost effectively. Consistent with this approach, the costs associated in developing road treatments and repairs are based on achieving a roadway pavement condition using Best Management Practices (BMPs). BMPs is utilized when a targeted PCI is achieved, as illustrated Figure 7 (page 1), "Relationship between PCI and Condition," of this report. Implementing this BMP improves the roadway condition to a level where roads only need preventive maintenance treatments (i.e., chip seals, slurry seals, cape seals). These treatments have the least impact on disruption to the public's mobility and private commerce. Furthermore, these types of treatments are more environmentally friendly than the next level of construction (thick overlay and reconstruction) that would be required.

► Seal Coat (Preventive) Treatments

A seal coat treatment follows the concept of preventive maintenance for preserving the pavement while it is still in good condition and prolonging its serviceable life. The following seal coat treatments are as described and implemented by the County by in-house forces and public contracts.

Chip Seal

A chip seal is a surface treatment applied to pavement with minimal surface distress to provide a new wearing surface, extend pavement life, and delay major rehabilitation or reconstruction. It is a process in which an asphalt emulsion is sprayed on the pavement then immediately covered by aggregate. Figure 16 illustrates the spreading of aggregate over the sprayed emulsion.



Figure 16. Spreading of chip over emulsion.

Slurry Seal

A slurry seal is a maintenance treatment applied to pavement to improve the functional characteristics of the pavement surface. It is a mixture of asphalt emulsion, aggregates and mineral fillers, which is mixed and placed in a continuous basis using a truck mixer. Prior to application, any surface distresses, such as cracks, are filled and sealed. After thoroughly

mixing the emulsion, aggregates and mineral fillers in the slurry truck's built-in pug mill, the slurry mixture is poured into a spreader box. As the truck moves forward, the slurry is extruded from the backside of the spreader box, see Figure 17. The box is capable of spreading the slurry over the width of a traffic lane in a single pass resulting in a uniform application. The slurry cures as the water evaporates and turns the freshly placed brown slurry into black slurry. Traffic can be returned once the slurry has cured, which is usually four to six hours.



Figure 17. Spreading of slurry.

Cape Seal

Cape seal treatment consists of a bottom course of chip seal covered with a wearing course of slurry seal. In a cape seal application, covering a single layer of chip seal with slurry seal prevents the aggregate from the chip seal application from being dislodged especially for roads with curb and gutter.

Both pavement surface treatments are non-structural preventive maintenance applications that are classified as pavement preservation techniques. Such techniques can extend pavement life and improve safety.

"GREEN" MATERIALS

The focus of this section is on recycling and reuse of materials in construction projects. These materials include reuse of existing pavements as well as other recycled materials such as scrap tires. Consideration is given whenever such materials meet the minimum engineering standards and are economically feasible. It should be noted that the use of recycled materials is made on a case-by-case basis based on thorough evaluation of material properties, past performance of the recycled material, benefit/cost analysis, and engineering judgment.

With high-volume industrial by-products, construction and demolition debris, and scrap tires being generated each year, hundreds of millions of waste materials are added to landfills and are a potential threat to both the environment and public health and safety. Such materials can have beneficial uses, particularly in roadway construction. Pavement made with these materials can be stronger, more durable and less costly. Recycling and reusing these materials saves energy, conserves natural resources, and reduces greenhouse gas emissions (carbon footprint).

In the interest of energy conservation, the environment and reduction of greenhouse gases, state and federal agencies as well as contractors are placing an emphasis on building "green" in the highway construction industry. The use of Reclaimed Asphalt Pavement (RAP) in hot mix asphalt, base stabilization and subgrade treatment using the Full Depth Reclamation (FDR) process, and rehabilitation/maintenance of existing roadways using Cold-in-place Recycling (CIR) method, are some of the recycling technologies being practiced in the County.

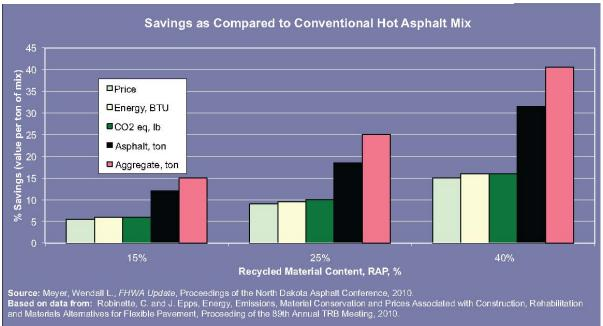
► Reclaimed Asphalt Pavement

Reclaimed Asphalt Pavement (RAP) – removed/reprocessed asphalt concrete pavement – is a commonly recycled material incorporated in the production of new Hot-Mixed Asphalt (HMA). RAP can be generated from a number of different sources including cold milling, full-depth removal, and pulverize-in-place operations of existing pavements. The use of RAP in HMA is the most efficient use of this material as it provides a reduction in virgin asphalt binder and aggregate demand, thus conserving natural resources. RAP is also used as recycled aggregate base and helps reduce the pavement structural section due to its increased strength in comparison to conventional aggregate base.

In California, Caltrans goal is 25 percent RAP in HMA. As of Feb 2013, Caltrans amended the 2010 Standard Specification and increased the use of RAP in asphalt up to 25%.

In Riverside County, the percentage of RAP is 15 percent of the virgin aggregate. The use of more than 15% RAP may potentially cause some long-term durability issue with the asphalt because of stability, swell, and moisture vapor susceptibility of the RAP in the asphalt mix. In light of this concern, the County will continue to allow up to 15% RAP until Caltrans and the asphalt industry come up with solutions to address durability.

From the chart illustrated in Figure 18, some environmental benefits and cost savings of using at least 15 percent RAP in conventional HMA will yield a reduction in asphalt by about 12%, a decrease of virgin aggregate by about 15%, and a reduction of greenhouse gas emissions at a rate of 5 pounds per ton of RAP used in the hot mix asphalt.





Price corresponds to materials, construction, rehabilitation, and maintenance costs based on Life Cycle Cost Analysis (LCCA) with environmental impact assessment. Energy (BTU) represents the requirements for construction materials processing and construction material production. CO2 eq (lb) is a measure of greenhouse emissions and it includes the production of raw materials, transportation, production and laydown of materials. Asphalt and Aggregate in tons are considered the natural resources. [Sources: Transportation Research Board and Federal Highway Administration (FHWA)].

Since 2005, the County has used over 115,000 tons of RAP in its pavement rehabilitation and reconstruction projects. This translates to approximately 100 lane miles of recycled county maintained roads and a reduction of 570,000 pounds of carbon emissions or the equivalent of about 45 passenger cars removed from the County roads.

Full-Depth Reclamation (FDR)

Full-Depth Reclamation (FDR) involves the pulverization of the asphalt layers of the pavement and a portion of the underlying materials in-place four to ten inches deep to produce a stabilized material. The stabilized material is mixed with asphalt emulsion, then shaped and compacted in preparation for a new wearing surface such as hot mix asphalt. The wearing surface is placed within one to three days of completing the FDR material. The FDR methodology is ideal for straightaway roadways such as arterials and collector roads.

Another method that involves the reuse of pavement material is Cold In-Place Recycling (CIR). Pavement is removed by cold planing to a depth of 3 to 4 inches leaving a small amount of pavement to support the equipment during the construction process. The material is crushed, sized and mixed with an asphalt emulsion and other additives. Then the material is placed and compacted. Within two to five days of placing the CIR material, a layer of hot mix asphalt is laid down. Typically, a 3-piece "train" is used consisting of a cold planing machine, a screening/crushing/mixing unit, and conventional laydown and rolling equipment. This "train" occupies only one lane, thus maximizing traffic flow. This process is also ideal for high volume roads.

• Rubberized Asphalt Concrete (RAC)

Rubberized asphalt concrete (RAC) is a road paving material made by blending ground tire rubber with asphalt to produce a binder, which is then mixed with conventional aggregate materials. This mix is then placed and compacted into a road surface. Benefits of using RAC are as follows:

Cost-effective

In most applications, RAC can be used at a reduced thickness compared to conventional asphalt overlays--in some cases at half the thickness of conventional material--which can result in significant material reduction and cost savings.

Durable, Safe and Quiet

RAC is long lasting. It resists cracking, which can reduce maintenance costs. RAC provides better skid resistance, which can provide better traction. Moreover, RAC retains its darker color longer so that road markings are more clearly visible and can reduce road noise.

Environmentally Friendly

California produces more than 40 million waste tires annually, of which approximately 75 percent are diverted from landfill disposal. Over the past few years, California has used more than 10 million waste tires in RAC paving projects, diverting them from landfills or illegal disposal.

Use of RAC in Riverside County

The County of Riverside has been using RAC since 1995. The county typically uses a 2-inch thick overlay on all RAC resurfacing projects. A 2-inch thick RAC overlay uses over 1,200 scrap tires per lane mile. This means that for a one-mile section of a four-lane highway, over 4,800 scrap tires can be used in creating a safer, quieter, longer-lasting road. Since 2005, the County has used over 315,000 scrap tires in its pavement rehabilitation projects. This translates to at least 260 lane miles of rubber treated county maintained roadway.

► Green Materials Usage Summary

A summary of the environmental benefits of recycling and reusing of roadway materials in road paving is as follows (as implemented by Riverside County):

- Reduction of 570,000 pounds of carbon emissions by substituting RAP in HMA
- 315,000 scrap tires diverted from the landfill by substituting RAC in HMA